BOOK TO BE PUBLISHED BY WILEY

Applied Multidimensional Geological Modelling: Enabling the Sustainable Use of the Shallow Subsurface

EDITORS: A.K. TURNER, H. KESSLER, M. VAN DER MEULEN

CONTACT: <u>kturner@mines.edu</u>

5th European Meeting on 3D Geological Modelling Bern, Switzerland – 21-21 May, 201

BOOK HAS 26 CHAPTERS IN 5 PARTS

- **1 INTRODUCTION AND BACKGROUND**
 - 4 CHAPTERS
- 2 BUILDING AND MANAGING MODELS
 - 11 CHAPTERS
- **3 USING AND DISSEMINATING MODELS**
 - 2 CHAPTERS
- 4 CASE STUDIES
 - 8 CHAPTERS
- **5 FUTURE POSSIBILITIES AND CHALLENGES**
 - 1 CHAPTER

Applied Multidimensional Geological Modelling: Enabling the Sustainable Use of the Shallow Subsurface PART 1: INTRODUCTION AND BACKGROUND

There are FOUR Chapters - they describe the economic, technological and institutional factors that influence geological modeling projects:

• CHAPTER 1: Introduction

٠

Why "Multidimensional" – fundamental technical and economic drivers – defines purpose, scope, and audience for book.

- CHAPTER 2: Geological Survey Data and the Move from 2-D to 4-D The GSO viewpoint – from several GSO's
- CHAPTER 3: Legislation, Regulation and Management Explains how modeling affects, and is affected by, laws and regulations.
- CHAPTER 4: The Economic Case for establishing Subsurface Ground Conditions and the Use of Geological Models

The Economic value of modeling – the viewpoint of the geotechnical industry

Applied Multidimensional Geological Modelling: Enabling the Sustainable Use of the Shallow Subsurface PART 2: BUILDING AND MANAGING MODELS

There are ELEVEN Chapters covering the entire spectrum of scientific, technical and economic issues that influence the creation of models:

A) FOUR CHAPTERS ON INITIAL TOPICS

- CHAPTER 5: Overview and History Of 3-D Modeling Approaches History of 3-D modeling; Mahomet Aquifer model sequence; overview Chapters 9-12.
- CHAPTER 6: Setting Up Effective and Efficient Workflows Custom 3-D modeling workflows produce significant gains in modeling efficiency, reliability, and meet goals.
- CHAPTER 7: Data Sources for building Geological Models Data source review: legacy vs new, elevations, surface vs subsurface, geophysics
- CHAPTER 8: Data Management Considerations Data management methods: managing data & models, properties, integrated models, transboundary issues

Applied Multidimensional Geological Modelling: Enabling the Sustainable Use of the Shallow Subsurface PART 2: BUILDING AND MANAGING MODELS

There are ELEVEN Chapters covering the entire spectrum of scientific, technical and economic issues that influence the creation of models:

B) FOUR CHAPTERS ON ALTERNATIVE MODEL-BUILDING APPROACHES

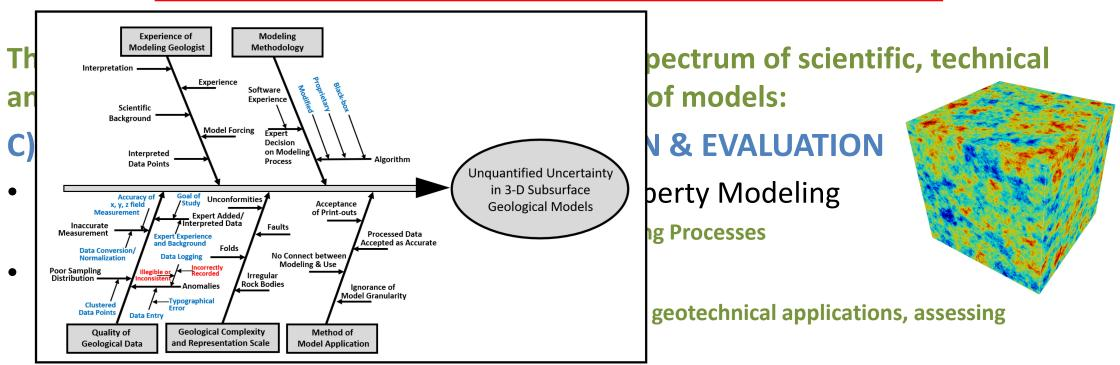
- CHAPTER 9: Model Creation Using Stacked Surfaces Using GIS-related data & methods (ArcGIS etc.)
- CHAPTER 10: Model Creation Based on Digital Borehole Records and
 Interpreted Geological Cross-sections

Subsurface data from Boreholes & cross sections (GSI3D, SubsurfaceViewer, and similar products)

- CHAPTER 11: Models Created as 3-D Cellular Voxel Arrays Techniques and uses of cellular models – examples from GEOTOP from the Netherlands
- CHAPTER 12: Integrated Rule-Based Geomodeling Explicit and Implicit Approaches

Modeling with surface fitting and implicit methods (GOCAD, GOCAD-SKUA, GeoModeller, etc)

Applied Multidimensional Geological Modelling: Enabling the Sustainable Use of the Shallow Subsurface PART 2: BUILDING AND MANAGING MODELS



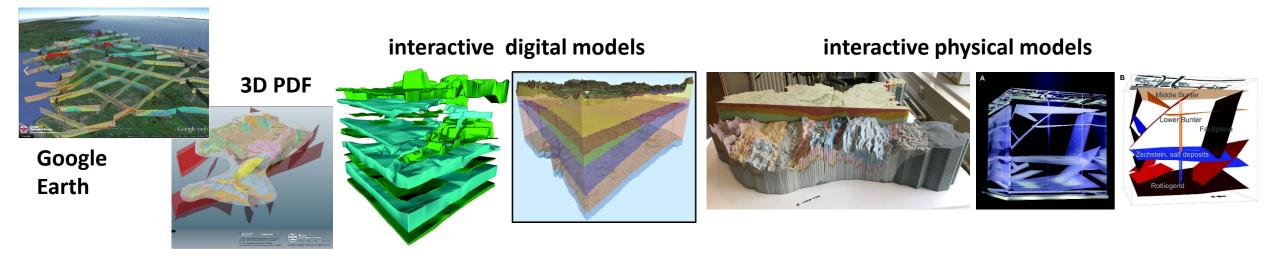
• CHAPTER 15: Uncertainty in Geological Models

Identifying and assessing all sources of uncertainty in models – how to communicate uncertainty

Applied Multidimensional Geological Modelling: Enabling the Sustainable Use of the Shallow Subsurface PART 3: USING AND DISSEMINATING MODELS

There are TWO Chapters - they include information derived from the COST SUB-URBAN project:

- CHAPTER 16: Emerging User Needs in Urban Planning Overview of urban planning, resilient cities, challenges for urban modeling, New Orleans example
- CHAPTER 17: Providing Model Results to Diverse User Communities Visualization, static printed products, data distribution, animations, interactive digital models, interactive physical models



<u>PART 4 – CASE STUDIES</u>

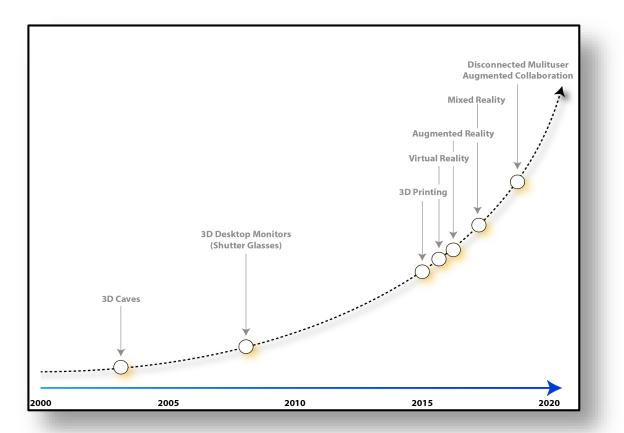
Each Chapter has 2-5 (average 3) Case Studies related to Theme.

- CHAPTER 18: Application Theme 1: Urban Planning
- CHAPTER 19: Application Theme 2: Groundwater Evaluations
- CHAPTER 20: Application Theme 3: Geothermal Heating/Cooling
- CHAPTER 21: Application Theme 4: Legislative and Regulatory Support
- CHAPTER 22: Application Theme 5: Geohazard Identification
- CHAPTER 23: Application Theme 6: Infrastructure
- CHAPTER 24: Application Theme 7: Construction Resources
- CHAPTER 25: Application Theme 8: Archeology & Historical Preservation

<u>PART 5 – FUTURE POSSIBILITIES AND CHALLENGES</u>

CHAPTER 26: Anticipated Technological Advances

Final Chapter summarizes the status quo and future possibilities.





SUMMARY:

- Book will total around 450 pages
- It will be published as both hard copy and E-book (digital)
- Individual chapters may be selected/purchased for university courses
- Manuscript is 98% complete in process of being transferred to JOHN WILEY (publisher)
- Copyright approvals being completed (please sign if asked!)

GOAL: to see book available in 2019!